

Walk 16: The Equilateral Triangle

Approximate time: 50 mins. Distance 1.5 miles or 2.4km

Start map reference: What3words: skate.faces.sensible Map ref: SU5798.6187.



A pleasant, easy walk especially attractive in early afternoon or late evening after rush—hour when traffic is minimal. There is an option of a longer

homeward route to further investigate the Baughurst countryside. Except in wet weather. wellingtons are not necessary, however if the longer route is chosen you may need stout boots in

many farm fields.

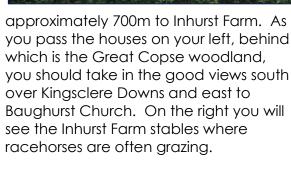




From the War Memorial proceed southwest along Wolverton Road leaving the Badgers Wood (This was the New Inn in the 1977 version!) on the right, for



be quite wet. Dogs should be kept on a lead throughout this walk which crosses





Walk 16: The Equilateral Triangle Version: 2.0

Page 1

Final



Turn left down Violet Lane and almost immediately turn left again at the signpost (Footpath No. II),



through gate and along the verge of an arable field.



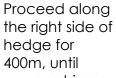
Keep to the edge of the

field and bear right at end of field. Still keeping to the edge of the field, turn left at the gap in the



copse. There is a footpath sign to guide. In the little copse, cross

the small stream using the walkway and emerge into another arable field.



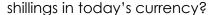












Walk 16: The Equilateral Triangle Version: 2.0

Page 2

Final





Continue along gravel road (Chapel Lane) until reaching Baughurst Road. Turn left, and now there are two options. Either continue along Baughurst Road passing

the old Police Station and the old Post Office on the left and thence back to the War Memorial.



Alternatively, opposite Bullers Farm, take the

right turn onto the track at the footpath sign.



After 60m turn left onto footpath between trees at the edge of the field and at the back of the houses along Baughurst Road. The pathway can be muddy in wet weather as the ditches

either side can become blocked but offers some great views over the farmland to the west.

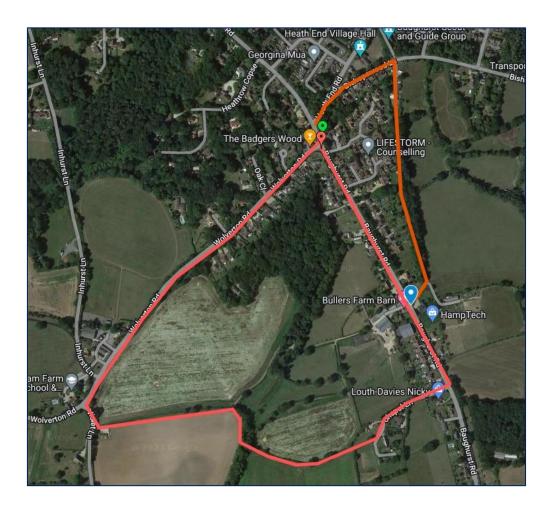


The path goes north for about 400m before emerging between houses onto Bishopswood Lane. Turn left and follow Bishopswood Lane back to the War Memorial.

Having earned a tasty meal or snack, the options are a return to the Badgers Wood pub for a meal and a pint or a short (400m) walk north along Heath End Road where Gourmet Queens will be pleased to serve a refreshing coffee and snack.



The map of the walk is below, with the route in red and the alternative ending to the walk is in orange. The alternative route will add about 400m onto the length of the walk, adding about 10 minutes to the total time.





APPENDIX 1 AMENDMENT HISTORY

These are the amendments to the version one of Walk16: The Equilateral Triangle last reviewed in May 2023.

Reference Amendment

All sections Updated text, added photographs and added option for footpath

return to end the walk. Walk renamed.

Initially Written: June 1977

Reviewed: May 2023

Review date: May 2024